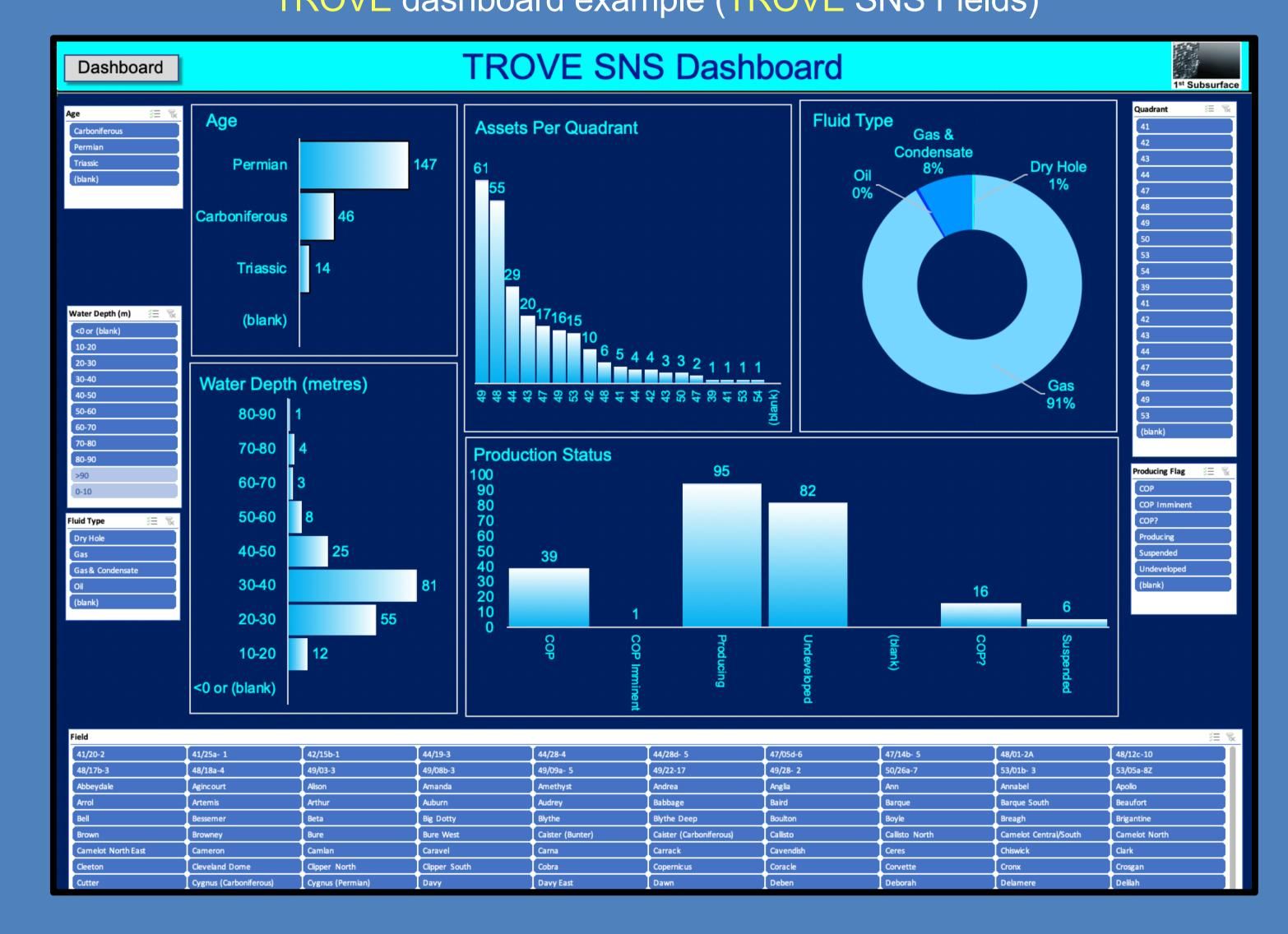
TROWE Databases



The technical subsurface analogue database featuring all producing fields, discoveries and all open-source prospects & leads in a basin.

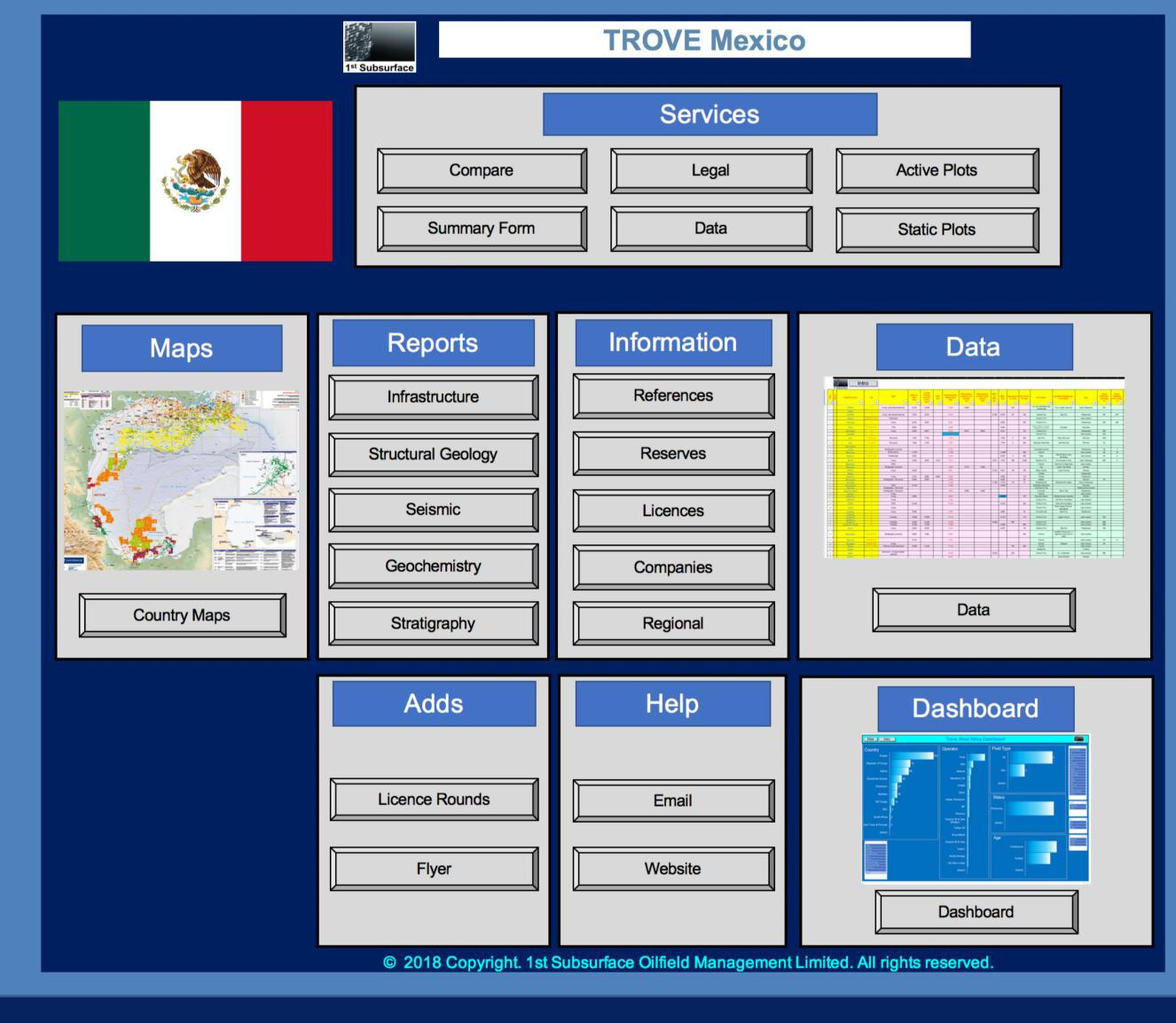
TROVE dashboard example (TROVE SNS Fields)

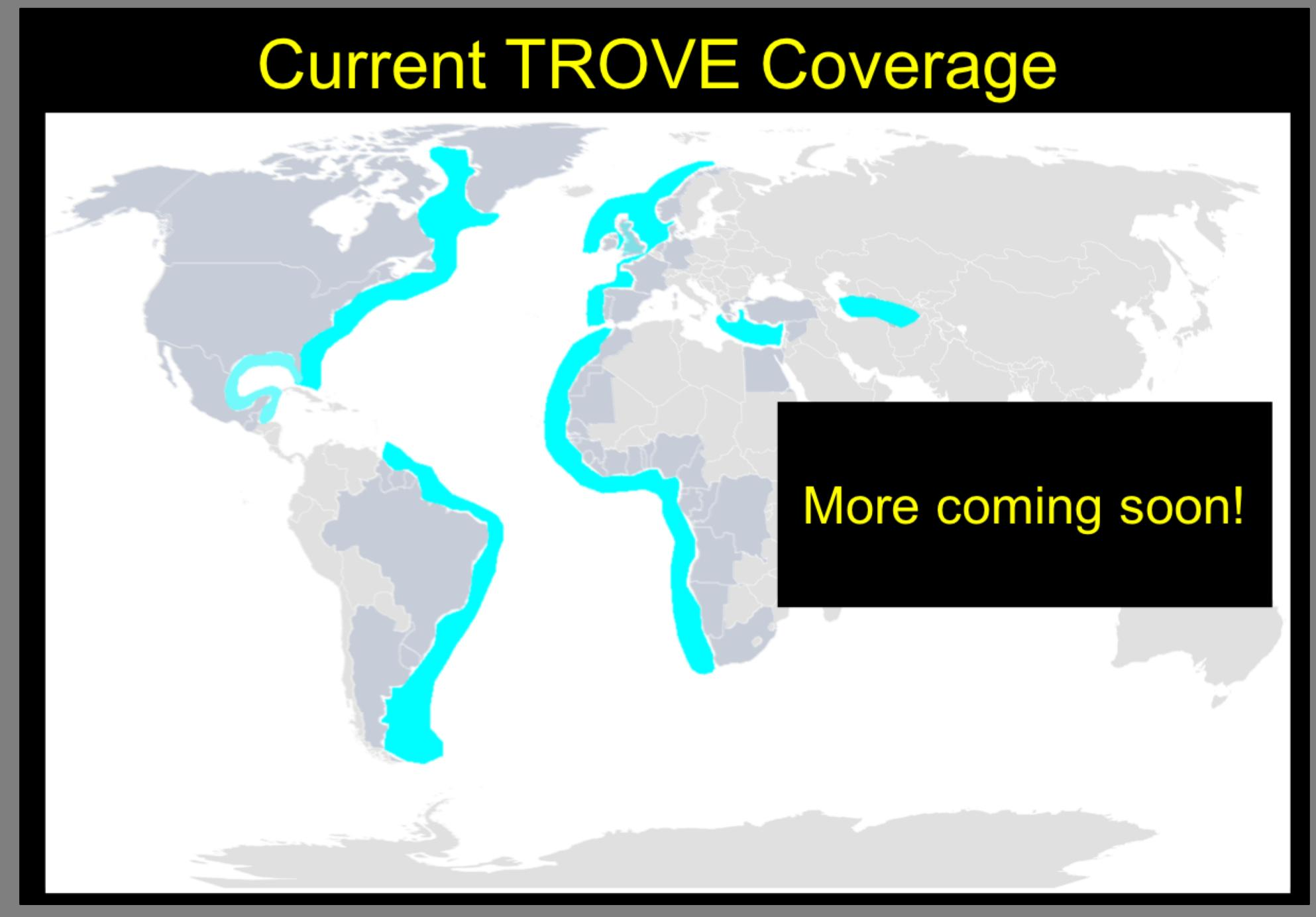


- * INTUITIVE INTERFACE
- * AUDITABLE
- * LEADS, PROSPECTS, DISCOVERIES & FIELDS

- * SUBSURFACE DATABASES
- * RICH GEOTECHNICAL DATA
- * IN-BUILT ANALYTICAL TOOLS

TROVE Interface – tailored to each database





| Area coverage | Region | Number of Countries |
|------------------------------|---------------------------------------------------|---------------------|
| UK | Outer Moray Firth | 1 |
| UK | NNS, CNS, SNS | 1 |
| UK, Ireland & Faroe Isles | Atlantic Margin | 3 |
| UK | Irish Sea UK, Isle of Man & Ireland | 1 |
| UK | Onshore | 1 |
| Norway | North Sea | 1 |
| Norway | Norwegian Sea & Barents Sea | 1 |
| Denmark | North Sea | 1 |
| Germany | North Sea | 1 |
| Netherlands | North Sea | 1 |
| Mediterranean | Eastern Mediterranean | 8 |
| Atlantic | France, Spain & Portugal | 3 |
| Atlantic | Offshore N.W. Africa, C.W. Africa, S.W. Africa | 23 |
| Atlantic | Offshore North America | 4 |
| Atlantic | Offshore South America | 7 |
| USA | Gulf of Mexico, Atlantic | 1 |
| Mexico | Onshore, Gulf of Mexico & Caribbean | 1 |
| Turkmenistan | Caspian Sea | 1 |
| Europe | Gas Storage Europe | 27 |
| MORE IN DEVELOPMENT | | |



